PERMIT

October 01, 2019

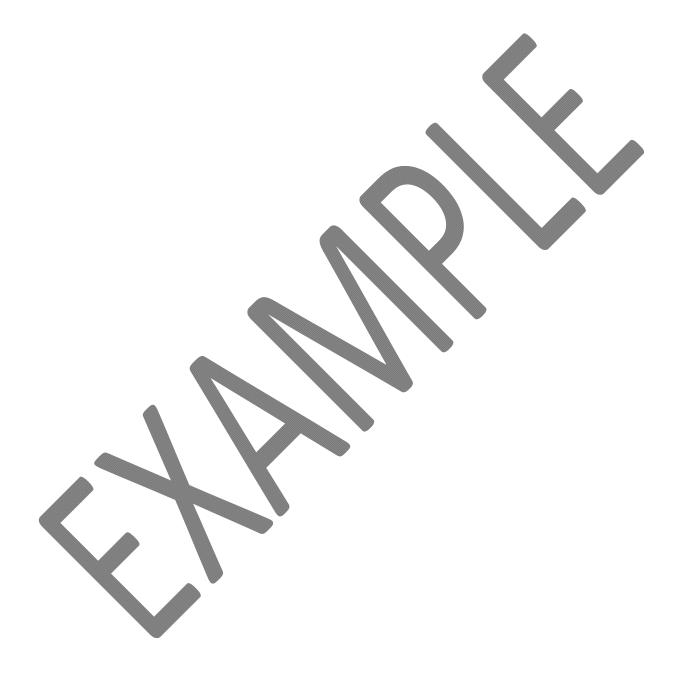
`Perr	nittor")	, having an office at 201-648 Terminal Avenue, Nanaimo, British Columbia, V9R 5E2 (the , is the beneficial owner of, or has the right to use, those lands and roads shown outlined in bold black on
		ollectively, the " Permit Area ").
2.		(the " Permittee ") wishes to enter onto the Permit Area for the purposes set out in section
CORI	PORATI	ion of the Permittor, as principal, by its duly authorized agent, MOSAIC FOREST MANAGEMENT ON (" Mosaic ") granting this Permit and other good and valuable consideration (the receipt and sufficiency reby acknowledged by the Permittee), the parties hereby agree as follows:
1.	comp	lit : The Permittor will permit the Permittee to enter the Permit Area subject to the Permittee's full liance with the following terms and conditions, as well as the terms and conditions set forth in Schedule of which the Permittee hereby acknowledges having read, understood and agreed to.
2.	Perm	The Permittee is authorized to use the Permit Area for the purpose of and no other purpose whatsoever.
3.		r: This Permit will be for the period from and including, 2019 to and including, 2020 (the " Term "), unless earlier terminated by the Permittor in accordance with the terms as Permit.
4.		The Permittee shall pay to the Permittor the sum of \$500.00 (plus GST) (the " Fee ") for its use and pation of the Permit Area under this Permit.
5.	250 Permi	esentatives: The Permittor's representative is the Access Coordinator, Legal and Real Estate, telephone:
5.	Perm	nittees Covenants: The Permittee will:
	(a)	a minimum of two (2) business days prior to each intended period of access; advise the Permittor's Representative in writing of the exact time(s) that the Permittor intends to access the Permit Area, or any portion thereof;
	(b)	have a copy of this Permit on them at all times that they are within the Permit Area such that it may be presented upon the request of any representative of the Permittor or Mosaic;
	(c)	cause any participants intended to use the Permit Area to complete and execute release agreements (see section 13 of Schedule B and Schedule C); and
	(d)	prior to exercising its rights under the Permit:
		(i) provide proof of insurance to the Permittor (see section 4 of Schedule B); and
		(ii) if applicable, execute and deliver the gate key form to the Permittor (see section 15 of Schedule B and Schedule E).
7.		owledgement : The Permittee acknowledges and agrees that Mosaic is entering into this Permit solely in pacity as agent for and on behalf of the Permittor, as principal, and that as a consequence all of the

obligations and liabilities to the Permittee under this Permit are solely and exclusively those of the Permittor and will not in any circumstances be considered to be obligations or liabilities of Mosaic.

, as principal, by its dul
authorized agent, MOSAIC FOREST
MANAGEMENT CORPORATION

Authorized Signatory Authorized Signatory

SCHEDULE A PERMIT AREA



SCHEDULE B TERMS AND CONDITIONS

- 1. <u>Applicable Laws and Permittor's Rules</u>. In exercising its rights under this Permit, the Permittee will comply with all applicable federal and provincial statutes, regulations, rules and directives and all rules, regulations and directives given verbally or in writing by the Permittor's Representative.
- Assumption of Risk. The Permittee acknowledges that the Permit Area is used for logging and forestry purposes and may present unusual hazards to the Permittee including, without limitation, oversized industrial traffic; lack of traffic controls; rough, unmaintained surfaces; natural hazards; primitive bridges and culverts; unstable surfaces and slopes; and poor alignment and visibility on the Permit Area. The Permittee will use the Permit Area at the Permittee's own risk. The Permittor will not be liable for and the Permittee hereby waives any claim, action, damage, liability, cost or expense which the Permittee, the Permittee's employees, agents, contractors, customers, permittees, invitees, licensees or any other persons for whom the Permittee is responsible at law may suffer, incur or be put to in connection with any occurrence on the Permit Area, or with the use and occupation of the Permit Area by the Permittee.
- 3. <u>No Representations</u>. The Permittee acknowledges that the Permittor has made no representation or warranty as to the state or condition of the Permit Area. The Permittee acknowledges that the Permittor has no obligation to repair, maintain or upgrade any roads situated on the Permit Area, and the Permittee's vehicles and equipment (including any vehicles and equipment of the Permittee's contractors and sub-contractors and the personnel operating such vehicles and equipment) are at the Permittee's risk and responsibility. The Permittee is accepting the Permit Area for use strictly on an "as is, where is" basis.
- 4. <u>Insurance</u>. The Permittee will take out and keep in full force and effect at all times during the Term:
 - (a) automobile liability insurance covering bodily injury (including passenger hazard) and property damage arising from the operation of owned and non-owned vehicles within the Permit Area, with inclusive limits of not less than \$2,000,000 for any one accident and, with respect to insurance on non-owned vehicles, the policy will provide coverage for liability assumed under this Permit;
 - (b) comprehensive general liability insurance ("**CGL Insurance**") with respect to the Permit Area in which the limit of liability will not be less than \$3,000,000 per person and \$3,000,000 per occurrence in respect of injury or death to one or more persons and in which property damage or loss liability occurring in connection with any exercise of the rights of the Permittee under this Permit by the Permittee, its successors or any of their respective employees, agents, contractors, customers, permittees, invitees, licensees or any other persons for whom the Permittee is responsible at law will not be less than \$3,000,000; and
 - (c) firefighting expenses liability insurance in which the limit of liability will not be less than \$1,000,000.

Such insurance will be with such insurers and on such terms and conditions (including deductibles) as are acceptable to the Permittor, acting reasonably. The Permittee will ensure that such insurance includes the Permittor and Mosaic as additional insureds and contains a cross-liability and severability of interests endorsement so that such insurance will protect the Permittor, the Permittee and the other insureds as if each were alone insured under such insurance. The Permittee agrees to waive its and its insurer's rights of subrogation with respect to the additional insureds. The Permittee's insurance shall be primary non-contributing with any insurance which may be maintained by the Permittor. The Permittee will pay all premiums for such insurance and will provide a copy of the certificates evidencing such insurance to the Permittor on request. Notwithstanding the foregoing, the Permittee will be entitled, for itself and its employees and no others, to self-insure for liabilities described in paragraphs (b) and (c) above provided that the Permittee is and remains either Her Majesty the Queen in Right of British Columbia or Her Majesty in Right of Canada, and further provided that this right shall not extend to any agent of the Permittee except the Permittee's employees.

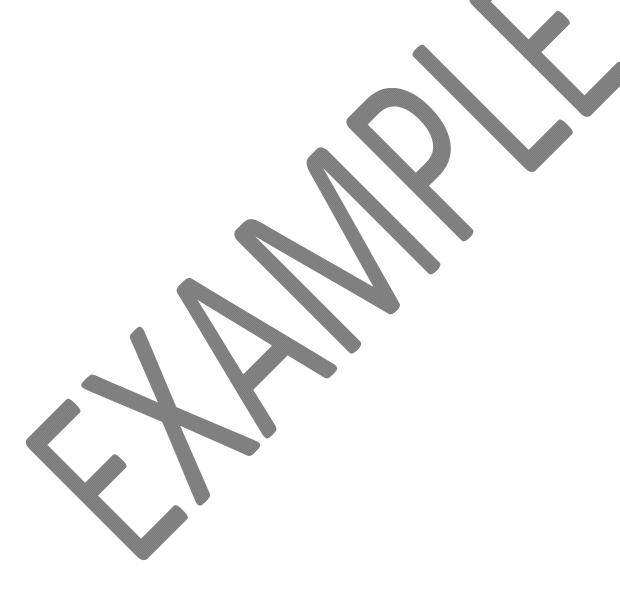
5. <u>Indemnity</u>. The Permittee will indemnify the Permittor, its partners, and its and their respective directors, officers, shareholders, employees and affiliates (including, without limitation, Mosaic) from and against any and all claims, actions, damages, liabilities and expenses (including, without limitation, all legal fees on a solicitor and own client basis and experts' fees and disbursements) in connection with loss of life, personal injury and/or damage to property or the environment arising from or out of any occurrence in or upon the Permit Area or other lands owned by the Permittor adjacent to or in the vicinity of the Permit Area in any way related to the exercising of the Permittee's rights under this Permit and any breach by the Permittee of any of the terms of this Permit.

6. Fires. The Permittee will:

- (a) not start or permit or suffer any open fires or any fire menace on the Permit Area at any time, except as may be permitted by the Permittor and then only in strict compliance with all the requirements of the Ministry of Forests, Lands, Natural Resource Operations and Rural Development;
- (b) take every reasonable precaution to prevent the escape of fire on or to the Permit Area or other lands or timber owned by the Permittor adjacent to or in the vicinity of the Permit Area;
- (c) conform to and observe all applicable provisions of and regulations under the *Wildfire Act* (British Columbia) and any other statute that has been or may hereafter be made in respect to the prevention and suppression of fires; and
- (d) will not smoke or permit smoking within the Permit Area.
- 7. <u>Road Usage</u>. The Permittee will comply with the safe driving procedures included as Schedule D (the "**Safe Road & Radio Use Procedures**") when using any roads situated on the Permit Area. The Permittor's vehicles and those of its contractors will have priority over all other users of any roads situated on the Permit Area.
- 8. <u>No Refuse</u>. The Permittee will ensure that all debris and garbage associated with the Permittee's use and occupation of the Permit Area pursuant to the Permit are removed from the Permit Area prior to the expiry of the Term.
- 9. <u>No Works</u>. The Permittee will not undertake any works that may alter the Permit Area in any way without obtaining the prior written consent of the Permittor.
- 10. No Nuisance. The Permittee will not engage in, carry on, commit or perform on the Permit Area any practice, act or activity that is or may become a nuisance or menace or that may in any way injure, disturb, adversely affect, annoy or otherwise interfere with the Permittor or any occupant or user of the Permit Area or any lands in the vicinity of the Permit Area including, without limitation, such party's interest, reputation or business, all as determined by the Permittor in its sole discretion.
- 11. <u>No Disparagement</u>. The Permittee will not make any statements, whether written or oral, or release or disseminate any information that may be contrary to the interests of the Permittor or adversely affect the reputation or business of the Permittor or its partners and affiliates.
- 12. Restrictions on Rights. The Permittor may at any time prohibit or restrict the exercise of any rights under this Permit for such periods of time as it determines, in its sole discretion. Without limiting the foregoing, the Permittor may regulate or stop any traffic or restrict activities within the Permit Area as required by weather conditions, fire hazard, logging activity or any other reason. The Permittor may deny access to the Permit Area to any person who do not possess identification satisfactory to the Permittor.
- 13. Release Agreements. If applicable, the Permittee will cause any participants intended to use the Permit Area to complete and execute release agreements in the form attached as Schedule C and will forward the originally executed release agreements to the Permittor within seven (7) days after the expiry of the Term.

- 14. <u>Third Party Compliance</u>. The Permittee will cause its employees, contractors, sub-contractors, members and invitees and any other person on the Permit Area as a result of this Permit to comply with the terms and conditions of this Permit including, without limitation, the obligation to take out automobile liability insurance as set out in section 4(a) of this Schedule B.
- 15. <u>Gates and Keys</u>. If it is necessary to pass through gates to access the Permit Area, the Permittor will require the Permittee to enter into an agreement in the form attached as Schedule E for the necessary gate key(s) and comply with the terms and conditions of such agreement at all material times.
- 16. <u>No Assignment</u>. The Permittee may not assign this Permit and any purported assignment will be null and void. If the Permittee is a company, a change in control of that company will be deemed to be an assignment of this Permit.
- 17. <u>Enurement</u>. This Permit is binding on and will enure to the benefit of the Permittee and the successors and assigns of the Permittor.
- 18. <u>Notice</u>. Any notice required to be given under this Permit will be deemed to be given if sent by email to either the Permittor's Representative or the Permittee's Representative.
- 19. <u>Termination</u>. The Permittor may terminate this Permit at any time and for any reason without advance notice to the Permittee.
- 20. <u>Survival</u>. The Permittee's duties and obligations which by their nature are intended to be performed or complied with following the expiry of the Term or earlier termination of this Permit will survive the expiry of the Term or earlier termination of this Permit.
- 21. <u>Collected Information</u>. In exercising its rights under this Permit the Permittee may make observations, take measurements, gather samples (including, without limitation, biological material) and collect data with respect to the Permit Area (collectively, the "Data"). During the Term and for as long as the Permittee is in possession of the Data or copies thereof, the Permittee will use the Data only in connection with the permitted purpose set out in section 2 of this Permit. During the Term and following its expiry or the earlier termination of this Permit, the Permittee will keep the Data in strict confidence and not share or distribute the Data without the consent of the Permittor, protect the Data from unauthorized and inappropriate use or disclosure by the Permittee or any other person with whom Data is expressly permitted to be shared under this Permit (each, a "Recipient") and will advise each Recipient that any use, non-use or reliance on the Data is entirely at the risk of the Recipient and is subject to the restrictions set out in this Permit. Upon receipt of a request from the Permittor, the Permittee will promptly, at its election, either return to the Permittor or permanently destroy the Data and all copies thereof that are in the Permittee's possession or control, and will ensure any Recipient of such Data does the same. The Permittee will be responsible for any breach by the Recipient of the foregoing obligations.
- 22. Reports. The Permittee acknowledges that the Permittor, as owner of the Permit Area, wishes to be kept appraised of the status and condition of the Permit Area to ensure the Permittor is able to respond on a timely basis to any occurrence or event concerning the Permit Area as would a prudent owner of the Permit Area. Accordingly, the Permittee, during the Term and for as long as the Permittee is in possession of the Data or copies thereof, will provide to the Permittor:
 - as soon as possible and in any event within 30 days of the expiry of the Term, a written summary of the Permittee's activities, such summary to include, without limitation, the Permittee's preliminary conclusions, if any, and to otherwise be in form and content satisfactory to the Permittor, acting reasonably;
 - (b) within a reasonable time following completion of any studies, tests, audits, surveys, investigations, reports, plans and other information concerning the Permit Area derived or prepared by the Permittee from the Data or otherwise (collectively, the "**Reports**"), copies of such Reports; and

- (c) prior to any public reporting, scientific publication or disclosure of any Reports, reasonable notice and an opportunity to review and comment on copies of such Reports.
- 23. <u>FOIPPA</u>. If the Permittee is subject to the Freedom of Information and Protection of Privacy Act (British Columbia) ("**FOIPPA**"), the Permittee acknowledges its obligations under section 21 of FOIPPA and further acknowledges that this Permit, the Data and the Reports, as applicable, unless publicly disclosed pursuant to section 22 of this Schedule B, are trade secrets or commercial, financial, labour relations, scientific or technical information of or about the Permittor supplied, implicitly or explicitly, in confidence, the disclosure of which, during the Term and for as long as the Permittee is in possession of the Data or copies thereof, could reasonably be expected to harm significantly the competitive position or interfere significantly with the negotiating position of the Permittor or result in similar information no longer being supplied to the Permittee or another public body by the Permittor when it is in the public interest that similar information continued to be supplied.



SCHEDULE C RELEASE AGREEMENT

THIS IS A LEGAL AGREEMENT. BY SIGNING THIS RELEASE AGREEMENT, YOU ARE INDICATING THAT YOU HAVE READ AND ACCEPT THIS CONTRACTUAL AGREEMENT AND THAT YOU UNDERSTAND YOU WILL WAIVE OR GIVE UP CERTAIN LEGAL RIGHTS INCLUDING THE RIGHT TO SUE OR CLAIM COMPENSATION (INCLUDING YOUR MINOR CHILD/WARD'S RIGHT TO SUE OR CLAIM COMPENSATION) FOLLOWING AN ACCIDENT.

PLEASE READ CAREFULLY!

	<u>(the "Permittee")</u>	and all activities in any way associated with the Permittee (the "Activities")
NAMI	E OF PARTICIPANT:	
	ADDRESS:	
	DATE OF BIRTH:	
TO:		, (the "Permittor"), and their related companies, partners, directors, officers,
	employees, representatives, licenthe " Releasees ").	nsees, permittees, invitees, contractors, subcontractors, agents and affiliates (collectively,

I am of the full age of 19 years or am the parent/legal guardian having full legal responsibility for decisions regarding my minor child/ward under the age of 19 and I HAVE READ AND UNDERSTOOD THIS RELEASE AGREEMENT PRIOR TO SIGNING IT, and I am aware that by signing this Release Agreement, I am irrevocably and forever waiving certain legal rights which I, my minor child/ward, and my or my minor child/ward's invitees, heirs, next-of-kin, executors, administrators, assigns and representatives (collectively, the "Releasors") may have against the Releasees.

I am aware that:

- the lands (the "**Lands**") used by the Permittee are owned by the Permittor and are accessed by private industrial road (the "**Road**") which the Permittor owns or has the right to use;
- the Lands and Road are used by the Permittor for logging and logging related activities;
- the Lands and Road are used by oversized loaded and unloaded logging trucks as well as other forest industry vehicles and equipment of every nature and kind ("Industrial Vehicles"); and
- the Industrial Vehicles have priority of use and right of way on the Lands and Road.

On behalf of myself and my minor child/ward, if applicable, I freely acknowledge, accept and fully assume the dangers and risks and the possibility of personal injury, death, property damage or loss resulting from me or my minor child/ward's participation in the Activities and use of the Lands and the Road.

MINOR PARTICIPANT

In consideration for allowing my minor child/ward to participate in the Activities, I hereby warrant and agree as follows:

- 1. I am familiar with and accept, on behalf of myself and my minor child/ward that there is the risk of serious injury and death in participation in the Activities and use of the Lands and the Road;
- 2. I have satisfied myself and believe that my minor child/ward is physically, emotionally and mentally able to participate in the Activities, and that her/his equipment, if applicable, is mechanically fit for her/his use;
- 3. I understand, and will instruct my minor child/ward, that all applicable rules for participation must be followed and that at all times sole responsibility for the personal safety of my minor child/ward remains with me;
- 4. I will advise my minor child/ward to immediately remove her/himself from participation, and notify the nearest person, if at any time she/he he senses or observes any unusual hazard or unsafe condition or if she/he feels any deterioration in

- her/his physical, emotional or mental fitness for continued participation;
- 5. I authorize emergency medical treatment in accordance with the best interests of my minor child/ward, should I not be present at the relevant time to grant consent myself; and
- 6. I agree to hold harmless and indemnify the Releasees from any claims or demands that might be made against the Releasees by my minor child/ward if this Release Agreement is declared void or unenforceable against my minor child/ward in whole or in part for any reason.

I HEREBY AGREE AS FOLLOWS:

1. **TO IRREVOCABLY AND FOREVER WAIVE ANY AND ALL CLAIMS** that I or any Releasor may have against the Releasees and to release the Releasees from any and all liability for any loss, damage, expense or injury, including death, that I or my minor child/ward may suffer or that my or my minor child/ward's next of kin may suffer, as a result of me or my child/ward's participation in the Activities or use of the Lands and the Road, due to any cause whatsoever, including negligence, breach of contract, or breach of any statutory or other duty of care, including any duty of care owed under the *Occupiers Liability Act*, on the part of the Permittor, and further including the failure on the part of the Permittor to safeguard or protect me or my child/ward from the risks, dangers and hazards of participating in the Activities and use of the Lands and the Road;

INITIAL HERE

- 2. **TO HOLD HARMLESS AND INDEMNIFY THE RELEASEES FROM ANY AND ALL LIABILITY** for any property damage or personal injury to any third party resulting from me or my minor child/ward's participation in the Activities and use of the Lands and the Road; and
- 3. **THAT** this Release Agreement will be effective and binding upon my and, if applicable, my minor child/ward's, heirs, next-of-kin, executors, administrators, assigns and representatives, in the event of me or my minor child/ward's death or incapacity.

SIGNATURE OF PARTICIPANT	DATE
SIGNATURE OF WITNESS	SIGNATURE OF GUARDIAN
(IF PARTICIPANT UNDER 19 YEARS)	

SCHEDULE D SAFE ROAD & RADIO USE PROCEDURES

The following procedures apply to all Mosaic Forest Management Corporation ("**Mosaic**") managed resource roads. All users must be familiar with these procedures to ensure safe traveling conditions. Any vehicles failing to follow the Mosaic Safe Road & Radio Use Procedures should be reported to the appropriate supervisor or Mosaic representative. Use of seatbelts is always mandatory.

Remember, roads are radio assisted – not radio controlled, drive accordingly, always expect the unexpected around every corner.

All vehicles:

- All road users must be fully licensed with correct endorsements, adequately insured for the vehicles intended use and follow all applicable driving legislation.
- All vehicles and drivers must comply with applicable rules, laws and regulations like WorkSafe, DOT, National Safety Code, *Motor Vehicle Act*, etc. This is to ensure proper driving, loading, securing, inspection and maintenance of all industrial road users.
- All vehicles must have Mosaic designated haul road frequencies for the operating area they are working or traveling
 in. Any cell phone use is not permitted on Mosaic resource radio roads, drivers need to pay attention to driving
 and listen to the radio traffic for safety.
- All heavy industrial vehicles have the right-of-way at all times.
- Heavy industrial vehicles have little opportunity to move off the center of the road grade, ensure you quickly find a turnout that enables adequate clearance for safe passage.
- Light vehicles must yield to heavy industrial traffic at all times. Light vehicles will always drive on the right side of the road and be ready to pull over as required.
- Observe and obey all posted signage. Do not proceed into an active area without proper clearance. No vehicles should be parked where they encroach or obstruct an active road.
- Check with the local Mosaic office to ensure you have contact information for the designated Prime Contractor if required. Road users must have a radio and know the current status of log hauling and other industrial use on the desired roads of travel.
- Maximum vehicle speed is 65 Km/ hr (unless otherwise posted). Road and weather conditions may warrant
 a slower speed, posted speed limits should never be exceeded. Ambulances and emergency vehicles will comply
 with speed limits.
- Drive by the road conditions, sight lines, dust or weather related visibility. Maintain safe distances when following
 other vehicles. Use caution when passing slower vehicles, never pass on a corner or until given clearance verbally
 or visually from logging trucks, low beds, graders, etc. Be aware that long loads of logs can sweep a vehicle off
 the road on corners.
- Vehicles must use headlights while travelling on logging roads year round.
- Report all road hazards immediately to the Prime Contractor or Mosaic representative.

Bridges:

- All bridges are one lane only. All heavy industrial vehicles will have the right of way over light vehicle traffic on bridges. Know where you are and pull over.
- Mosaic bridge inventory is managed to support industrial traffic. When in doubt ask.

Note: Notify Mosaic representative prior to walking (point loading) across structures with equipment 35 tonnes or greater to ensure structure can safely support the weight.

RADIO USE PROCEDURES:

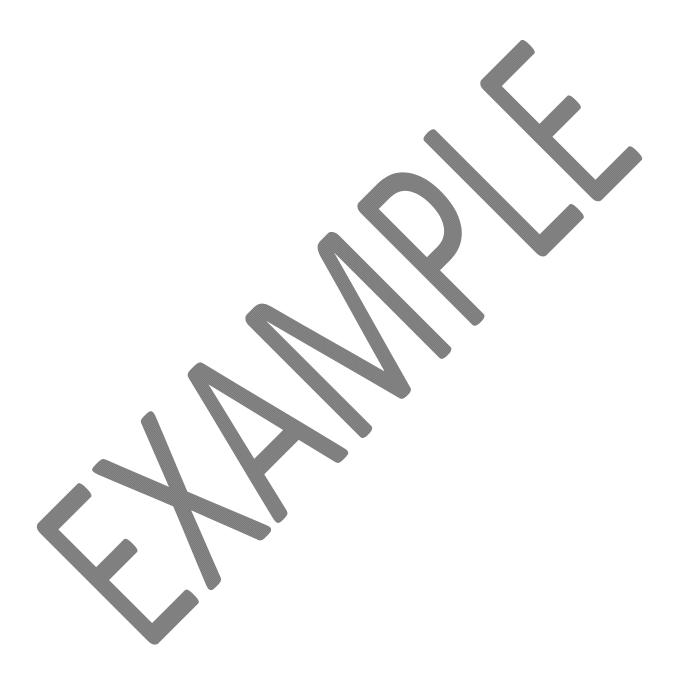
Known Hazards

1. Losing track of your location	5. Unnecessary radio chatter
2. Losing track of other vehicles location	6. Using the wrong frequency
3. Meeting oncoming vehicles without a	7. "Walking over" other calls
radio	8. Being distracted (i.e. phones, music,
4. Not following calling procedures	passengers)

Minimum guidelines are stated below for all traffic, it is very noteworthy that some road headings require more communication, narrow winding roads that are busy may require users to call more frequently, be Safe and consistent when conditions change.

- Note the standard radio call sequence is: road name => km => direction => vehicle type as noted below other than logging trucks.
- All heavy industrial vehicles must call when entering a new road heading, and at a minimum frequency
 of every 2 km's loaded or empty or when resuming along a road after having been stopped for an extended
 period of time.
- **Heavy industrial vehicles** will use the terms "**loaded**" when km's are decreasing and "**empty**" when km's are increasing. For example: "**Buckley 6km loaded**".
- **Heavy industrial vehicles** other than log trucks will identify themselves. For example: "Buckley 4km loaded gravel truck" or "Chemainus 2km empty grader".
- Low beds will identify themselves when calling, for example when increasing km's with a machine on deck low beds will call "Holt 6km empty Low bed, machine on"
- **Heavy industrial vehicles**, in some rare cases log trucks may be loaded while increasing km's, in this event trucks will call for example "Road name 6km empty trailer down".
- Light Vehicles must call when entering a new road heading, and at a minimum frequency of every 5 km's or when resuming along a road after having been stopped for an extended period of time. As noted above this may need to increase on busy roads.
- **Light vehicle traffic** will use the terms "**down**" when km's are decreasing and "**up**" when kms are increasing. For example: "**Buckley 6km down**".
- **Some locations have Radio Control Points** (RCP's). RCP's will be established for high risk road sections and will be marked as RCP's on the signage, these are must call points.

SCHEDULE E GATE KEY FORM



GATE KEY FORM





☐ TimberWest Forest Company

Island Timberlands Limited Partnership

In consideration of the benefits derived by the Key Holder from the receipt of key(s) (the "Key(s)"), the right to use the Key(s) for the Authorized Use, and other good and valuable consideration, the Key Holder hereby acknowledges and agrees to the following terms and conditions in favour of TimberWest Forest Company and Island Timberlands Limited Partnership (together, the "Company"):

The Key Holder shall use the Key(s) only for the Authorized Use.

- The Key Holder shall leave any gate it passes through in the same state (open/closed and locked/unlocked) it finds it, and when passing through any closed and locked gate shall not allow any other person or vehicle through such gate.
- The Key Holder shall notify the company representative immediately of any emergency relating to the Company's lands, roads, gates or other property.
- The Key Holder shall notify the Company immediately if the Key(s) has/have been lost, stolen or misplaced.
- If the Key(s) is/are lost, stolen or misplaced, then the Key Holder shall pay the Company \$500.00 per key or, at Company's discretion, forfeit the key deposit held in trust or pay the costs incurred as a result of replacing the lock system.
- The Key Holder shall not permit third party use of the Key(s) without the Company's prior written approval.

The Key Holder's rights hereunder will terminate on the earlier of (a) the Expiry Date, and (b) the date the Key Holder receives a notice from the Company requiring return of the Key(s), which the Company may deliver at any time and for any reason. The Key Holder shall return the Key(s) to the Company within 10 days of such termination, and its obligations hereunder will survive until the Key(s) has/have been so returned.

Date Issued:	, 2019	Expiry Date	, 2020	Date Returned	!		
☐ Deposit Requir	ed (\$)500.00	☐ Deposit Not	Required	Deposit Returned	!		
Key ID		Key Col	our	Key N	Key Number		
Authorized Use:	ACCESS TO TH	E PROPERTY FO	R THE PURPOSE O	F:			
Company Representative							
The Key Holder :	The Key Holder :						
User Type							
Company							
Address							
Address							
Signature x							